Pennsylvania Historical and Museum Commission Inventory of Historic Places

Official use only NUMBER:

SEE INFORMATION SHEET BEFORE FILLING OUT FORM PLEASE TYPE

	CAL NAME O					
2 LOCATION STREET	ON:		CITY _	Lewis	sberry	
TOWNSHIP	Fairview	COUNT	Y York		Congression	nal District 19
3 CLASSIF	ICATION:				PRESEN	NT USE
CATEGORY X district building(s) structure site object	OWNERSHIP — private — public — both PUBLIC ACQUISI — in process — being considered	STATUS X occupie — unoccup — work in	pied	XCo XEd _En _Go _Inc	mmercial ucational tertainment vernment lustrial litary	MuseumPark X_Private Residence X_ReligiousScientificTransportationOther
	RSHIP: e; See Attached		STREET	71	P	
5 LOCATION COURTHOUSE, REGION CO	ON of LEGAL STRY OF DEEDS, ETCY st Market Street	DESCRI	PTION:		COUNTY	York
	NTATION in I					
	1979-1981 FED URVEY RECORDS: 1) HYI		STATEXI ce of Historic Pr	LOCA		
CITY 1) York	2) Harrisburg		STATE Pennsylv	rania		

7

DESCRIPTION:

Check One

Original Site X

Moved Date ____

Architectural Description: A written description including features such as stories in height, length and width, number of bays, alterations and additions to the main structure; type of roof, windows, door, chimney design and placement, materials and style of construction; and a floor plan, if possible.

Lewisberry presents a town streetscape of single two story houses built close to the street with long narrow back yards containing gardens and outbuildings. Most of the clapboard houses would be log if the siding were removed. The backyard outbuildings are mainly original summer kitchens, stable and workshops such as blacksmith, gunsmith, and tinsmith shops. Two inns are still standing although one is greatly disguised by aluminum siding and fake stone. The plot on which Eli Lewis's store once stood is now occupied by a Victorian cut stone commercial building built by Dr. Hetrick, the long-time town physician. Two cut, red sandstone houses (dated 1815 & 1816) dominate Front Street west, while Front Street east is anchored by a one story stone cabin of 18th century origin. Market Street is lined with log structures and features a two story brick Classic Revival school building built in 1856, on a corner of the intersection intended to be the town square.

Just west of the borough limits is a cluster of buildings significant to the town's development: a stone mill built in 1785 and still containing some original equipment, the first miller's house and barn of typical stone German construction, the second miller's house of Georgian style, and the third miller's house, a frame carpenter's Gothic residence, and a large stone house built in 1796 by a person who ran the tannery which served this area.

The plot plan of the village follows the 1796 plan and consists of a square grid of streets with long narrow lots averaging 50 ft. wide and 150 to 200 ft. long, having the house on the very front of the lot near the street. The mill and tannery complex is on the west side of Bennett's Run and is arranged along the stream line rather than the street grid plan.

The buildings indicate an interesting range of affluence, from several grand two and one half story Georgian houses to very modest one and one half story cabin type structures. The back street views present an amazing array of summer kitchens, small barns, work shops, outhouses, etc., mostly capped by red tin roofs, making a striking picture among the neat green backyard vegetable gardens.

Many of the houses which date from the 1800-1825 period have been Victorianized by the addition of porch, roof and window trim. These sawn brackets and applied scrollwork are identical on several houses, indicating the same local carpenter may have done all the work. However, despite the clapboard and gingerbread, the early nineteenth century log houses shine through with massive chimneys, small window openings, steep roof slopes, and broadly horizontal ground hugging lines.

The boundaries of the Historic District were selected to closely follow the early borough boundaries, including the early industrial complex across Bennett's Run and excluding some recently constructed buildings at the east end of town. Within the district there are only about 12 buildings not contributing to the character of the district and of these only the pizza shop on the square is a glaring intrusion, the others being twentieth century bungalow type houses. These twelve parcels are indicated in red on the tax parcel maps.

8 SIGNIFICANCE:

ECONOMICS

Statement: Write in your own words a brief statement of significance for each area

PERIOD		Date of construction:				
	1600 - 1699 1700 - 1799 K		1800 - 1899 K 1900 - Present		architect:builder:	7
AREA			A THE RESIDENCE OF THE PROPERTY OF THE PROPERT			
	- ARCHEOLOGY-PREHISTORIC - ARCHEOLOGY-HISTORIC X AGRICULTURE X ARCHITECTURE - ART	<u>_</u> <u>x</u>	EDUCATION ENGINEERING EXPLORATION/SETTLEMENT INDUSTRY LANDSCAPE ARCHITECTURE	_	SCULPTURE	

X COMMERCE LAW
COMMUNICATIONS LITERATURE
COMMUNITY PLANNING MILITARY
CONSERVATION MUSIC

THEATER
TRANSPORTATION
OTHER (SPECIFY)

___ PHILOSOPHY _____

The town of Lewisberry was laid out in 1796 by Eli Lewis, a Quaker store-keeper. The village quickly became the focal point of this rich agricultural area. Services offered to the farmers included Lewis' store established in 1780, a grist mill built on Bennett's Run by John Harmon in 1785, as well as blacksmith and tinsmith shops and wagon wheel works. By 1825, the manufacturing of guns, matches, farm implements, small coffee mills, and window springs had developed. Also a tannery, saw mill and earthenware pottery shop were located near the borough. Eight day clocks were manufactured by Amos Clark, and William Smith published an agricultural newspaper beginning around 1835. In 1815 a post office was established and in 1832 the town was incorporated, becoming the third borough in York County. The most prosperous period of Lewisberry's development was between 1830 and 1845.

The citizens of Lewisberry supported education from the town's inception and in 1865 built a two story brick school house. This building housed the elementary school on the first floor and a three year high school upstairs. Though now empty, plans for re-use as a library are underway. At one time the town also maintained its own telephone company and continues to have its own electric company. Lewisberry was a self-sufficient community during most of the nineteenth century.

Lewisberry has not changed very much since its self-sufficient years. Still a small town, the character of its past remains and is reflected in its architecture. The original plots have not been broken up and industry has not taken over any of the earlier residential areas.

The original frame structures were "modernized" in the Vicotrian era with the addition of large porches and gingerbread trim, but the nature of the earlier buildings remains evident in the bay proportions and the chimneys. These structures blend nicely with the larger Georgian homes, also built in the nineteenth century.

Gibson, John. <u>History of York County, PA</u> Chicago; F.A. Battey Pub. Co. 1886 Nichols, Beach. <u>Atlas of York Co., PA</u> Philadelphia; Pomery, Whitman & Co.1876 Prowell, George R. <u>History of York County, PA</u> Chicago; J.H. Beers & Co. 1907

10 GEOGRAPHICAL DATA:

Acerage of NOMINATED PROPERTY Approx. 40 acres

UTM REFERENCES

A 18 34 10 00 4444 445 0 ZONE EASTING NORTHING
C 18 3 41 580 4444605 B 18 3 4 1 8 4 5 4 4 4 4 2 4 0 20NE EASTING NORTHING
D 18 3 4 1 8 2 5 4 4 4 4 4 6 0

FORM PREPARED BY:

NAME Rebecca S. Roberts

ORGANIZATION Historic York, Inc TELEPHONE 717 843-0320 (if any)

P.O. Box 2312 York

STATE Pennsylvania ZIP 17405 DATE 11/5/80; 10/81

12 SEND COMPLETED FORM TO:

Office of Historic Preservation

Pennsylvania Historical and Museum Commission

P. O. Box 1026 Harrisburg, Pennsylvania 17120

#8 Significance continuation Lewisberry

For the most part, intrusions are the twentieth century buildings, some of which are hidden from view by large trees. The few very obvious intrusions comprise only a small portion of the whole district, and could be made to blend in with very little alteration or with appropriate land-scaping.

As a whole, Lewisberry is a fine example of a somewhat affluent York County community, rather untouched by the twentieth century development that has transformed many comparable communities.

United States Department of the Interior Heritage Conservation and Recreation Service

National Register of Historic Places Inventory—Nomination Form

For HCRS use only received date entered

Type all entries—co		sections		
1. Name				
historic Lewisb	erry			
and/or common				
2. Location	on			
				not for nublication
street & number		Fairview Tow	nship	not for publication
city, town Lewisbe	rry Borough a		congressional district	19
state Pennsylva	nia code	e count	y York	code
3. Classif	fication			
X district building(s) structure	nership _ public _ private _ both blic Acquisition _ in process _ being considered	Status X occupied — unoccupied — work in progress Accessible X yes: restricted — yes: unrestricted — no	entertainment government	museum park x private residence x religious scientific transportation other:
name Multiple	of Prope			Services 1
street & number				
city, town		vicinity of	state	
5. Location	on of Leg	al Descript	ion	
courthouse, registry o	f deeds ata Vor	k County Court	House	
courtnouse, registry o	r deeds, etc.	k country court	nouse .	
street & number 28	8 East Market	St.		C. C
city, town York			state	Pennsylvania
The second secon		In Factories		Pennsylvania
6. Repres	entation	in Existing	Surveys	
title Historic Si	ites Survey-Y	ork Co. has this p	property been determined e	elegible? <u>X</u> yes n
date 1979-80			X federal sta	ate county loca
depository for survey			reservation Museum Commission	
city, town		sburg. PA 17120	state	

7. Description

Condition excellent	deteriorated	Check one X unaltered	Check one X original site	
X good fair	ruins unexposed	X altered	moved date	The state of the s

Describe the present and original (if known) physical appearance

Lewisberry presents a town streetscape of single two story houses built close to the street with long narrow back yards containing gardens and outbuildings. Most of the clapboard houses would be log if the siding were removed. The backyard outbuildings are mainly original summer kitchens, stables, and workshops such as blacksmith, gunsmith, and tinsmith shops. Two inns are still standing although one is greatly disguised by aluminum siding and fake stone. The plot on which Eli Lewis's store once stood is now occupied by a Victorian stone commercial building built by Dr. Hetrick, the longtime town physician. Two cut, red sandstone houses (dated 1815 & 1816) dominate Front St. west, while Front St. east is anchored by a one story stone cabin of 18th century origin. Market St. is lined with log structures and features a two story brick Classic Revival school building built in 1856 on a corner of the intersection intended to be the town square.

Just west of the borough limits is a cluster of buildings significant to the town's development: a stone mill built in 1785 and still containing some original equipment, the first miller's house and barn of typical stone German construction, the second miller's house of Georgian style, and the third miller's house a frame carpenter's gothic residence, and a large stone house built in 1796 by a person who ran the tannery which served the area.

The plot plan of the village follows the 1796 plan and consists of a square grid of streets with long narrow lots averaging 50 ft. wide and 150 to 200 ft. long, having the house on the very front of the lot near to the street. The mill and tannery complex is on the west side of Bennett's Run and is arranged along the stream line rather than the street grid plan.

The buildings indicate an interesting range of affluence, from several grand two and one half story Georgian houses to very modest one and one half story cabin type structures. The back street views present an amazing array of summer kitchens, small barns, work shops, outhouses, etc., mostly capped by red tin roofs, making a striking picture among the neat green backyard vegetable gardens.

Many of the houses which date from the 1800-1825 period have been Victorianized by the addition of porch, roof and window trim. These sawn brackets and applied scrollwork are identical on several houses indicating the same local carpenter may have done all the work. However, despite the clapboard and gingerbread, the early nineteenth century log houses shine through with massive chimneys, small window openings, steep roof slopes and broadly horizontal ground hugging lines.

The boundaries of the Historic district were selected to closely follow the early borough boundaries, including the early industry complex across Bennett's Run and excluding some recently constructed buildings at the east end of town. Within the district there are only about 12 buildings not contributing to the character of the district and of these only the pizza shop on the square is a glaring intrusion, the others being twentieth century bungalow type houses. These twelve parcels are indicated in red on the tax parcel map.

8. Significance

inglandscape architecture religionlaw scienceliterature sculpture military social/ music humanitarian ment philosophy theater politics/government transportation

Statement of Significance (in one paragraph)

The town of Lewisberry was laid out in 1796 by Eli Lewis, a Quaker storekeeper. The village quickly became the focal point of this rich agricultural area. Services offered to the farmers included Lewis's store established in 1780, a grist mill built on Bennett's Run by John Harmon in 1785, as well as blacksmith and tinsmith shops, and wagon wheel works. By 1825 the manufacturing of guns, matches, farm implements, small coffee mills, and window springs had developed. Also a tannery, saw mill and earthenware pottery shop were located near the borough. Eight day clocks were manufactured by Amos Clark and William Smith around 1835 published an agricultural newspaper. In 1815 a post office was established and in 1832 the town was incorporated, becoming the third borough in York County. The most prosperous period of Lewisberry development was between 1830 and 1845.

The citizens of Lewisberry supported education from the town's inception and in 1856 built a two story brick school house. This building housed the elementary school on the first floor and a three year high school upstairs. Though now empty, plans for re-use as a library are underway. At one time the town also maintained its own telephone company and continues to have its own electric company. Lewisberry was a self-sufficient community during most of the nineteenth century.

9. Major Bit				The second second second second
ibson, John. His	tory of York Cou	unty, PA C	hicago; F.A.	Battey publishing
ichols, Beach. A	tlas of York Co	., PA Phil.	; Pomery, Whi	tman & Co. 1876
rowell, George R. 1907	History of York	k County, P	A Chicago; J.	H. Beers & Co.
10. Geogra	phical Data			
Acreage of nominated prop		y 40 acres		
Quadrangle name Steel UMT References	ton		Quadrang	le scale 1/24,000
A 1 8 3 4 1 0 0 0 Easting	4 ₁ 4 ₄ 4 ₁ 4 ₄ 5 ₁ 0 Northing	B 1 ₈	3 4 1 34 5 Easting	4 4 44 2 40 Northing
c 1 18 3 411 5 1810	4,44,4 60,5	D 1 ₁ 8	34,182,5	4 4 4 4 4 60
E 1 18 3 4 1 4 4 5	4,44,3 8,0,0	F 1 8	3 4 0 8 5 0	44 4 4 4 2 10 10
G		н 🔟		
Verbal boundary description the area north eather alley paralle Bennett's Run, no	st of Fourth St. 1 to Front St.	and the and In addition	rea north wes	t of Lewis St. an ties west of
List all states and count		0		
state	code	county	<u> </u>	code
state	code	county		code
11. Form Pr	epared By			
)			
Rebecca	S. Roberts	- 1	data av	5 4000
	c York, Inc.	D 0040	date November	5, 1980
street & number 135 Wil	Ilis Run Rd. P.O). Box 2312	telephone717-843	3-0320
city or town York			state Pennsylv	vania 17405
12. State H	storic Pres	ervation	Officer C	ertification
The evaluated significance	of this property within the	state is:		
national	state	local		
As the designated State His 665), I hereby nominate this according to the criteria and State Historic Preservation	property for inclusion in t procedures set forth by t	the National Regist	ter and certify that it h	as been evaluated
	officer signature			
title Ear HCBS use only			date	
For HCRS use only I hereby certify that the	is property is included in	the National Regis	ter	
			date	
Keeper of the National Re	gister			
Attest:			date	
Chief of Registration			uate	

#10 Verbal boundary description - Lewisberry Borough

Using Map P-F, and beginning on north side of Lewisberry Rd. (new route 250) at point where it meets the Lewisberry Borough/Newberry Township Line. Proceed from this point north 29°east, 800'; thence north 62.5° west 375'; thence south 27°west, 425'; thence north 66°west, 425'; thence south 53°west, 74'; thence north 44°west 75'; thence north 75°west, 50'; thence south 13°west', 50'; thence south 1°west, 50'; thence south 75.5° west, 275'; thence south 20°west, 70'; thence south 58.5°east, 50'; thence south 17° west, 50'; thence north 79°west, 75'; thence south 18° west, 375'; thence north 65°east, 100'; thence south 46°east, 375'; thence north 45.5° east, 125'; thence south 70.5°east, 175'; thence north 5°east, 425'; thence north 58°east, 75'; thence south 53.5°east, 500', to point of beginning.

Pennsylvania Historical and Museum Commission Inventory of Historic Places

Official use only NUMBER:

SEE INFORMATION SHEET BEFORE FILLING OUT FORM PLEASE TYPE					
	CAL NAME OF PROPERTY: Lewisberry	RECEIVED			
2 LOCATION STREETNOWNSHIP	ON:	PH & MC Historic Preservation			
TOWNSHIP	COUNTY	Congressional District 14			
CATEGORY X. district — building(s) — structure — site	OWNERSHIP STATUS — private — public — public — work in progress	PRESENT USE Agriculture X Commercial X Educational Entertainment Government Industrial Agriculture X Park X Private Residence X Religious Scientific Transportation	e		
- object	PUBLIC ACQUISITION in process being considered X Yes: restricted Yes: unrestricted No SHIP:	_Military _Other			
NAME Multiple	STREET		_		
CITY,TOWN	STATE	ZIP			
5 LOCATIO COURTHOUSE, REGIS STREET West Ma	ON of LEGAL DESCRIPTION: STRY OF DEEDS, ETC. Arket Street CITY, TOWN York	county_York			
REPRESENTATION in EXISTING SURVEYS: TITLE OF SURVEY: Historic Sites Survey - York County					
	1979-80 FEDERAL□ STATE 🖔	LOCAL			
	JRVEY RECORDS: Historic York, Inc.				
CITY	STATE				

DESCRIPTION:

Check One
Original Site X

Moved 🗌 Date ____

Architectural Description: A written description including features such as stories in height, length and width, number of bays, alterations and additions to the main structure; type of roof, windows, door, chimney design and placement, materials and style of construction; and a floor plan, if possible.

Lewisberry Borough presents a town streetscape of two story houses built close to the street. Most of the white clap board houses would be log if the siding were removed. The backyard out buildings are mainly original summer kitchens, stables, workshops such as blacksmith, gunsmith, tinsmith shops. Two hotels are still standing although one is greatly altered. The plot on which Eli Lewis's store once stood is now occupied by a Victorian stone commercial building. Two cut, red sandstone houses (dated 1815 & 1816) dominate Front St. west while east of Market St., Front St. is anchored by a one story stone cabin of 18th century origin. Market St. is lined with log structures and features a brick school building built in 1856 on a corner of the intersection intended to be the town square.

Lewisberry's boundaries have not changed significantly in the past hundred and fifty years. A few new homes have been built at the northern end of town but Front and Market Streets have not seen very much change. The plot plan of the village follows, the 1796 plan and consists of a square grid of streets with long narrow lots averaging 50 ft. long having the house on the very front of the lot near the street.

The buildings indicate an interesting range of affluence, from several grand two and one half story Georgian plan houses to very modest one and one-half story cabin type of structures. The back yards present an amazing array of summer kitchens, small barns, work shops, outhouses, etc. mostly capped by red tin roofs, making a striking picture among the neat backyard vegetable gardens.

Many of the houses which date from the 1800-1825 period have been Victorianized by the addition of porch, roof and window trim. These sawn brackets and applied scrollwork are identical on several houses indicating the same local carpenter may have done all the work. However, despite the clapboard and gingerbread, the massive chimneys, fenestration, steep roof slopes, and horizontal ground hugging lines of early nineteenth century log houses shine through.

The boundaries of the historic district were selected to closely follow the early borough boundaries and to exclude recently constructed buildings. Within the district there are only about 12 intrusions as indicated in red on the tax parcel map.

8	SIGNIF	ICANCE:
PERI	OD	
		1600 - 169
		1700 179
ARE	Δ	

Statement: Write in your own words a brief statement of significance for each area checked.

PERIOD		Date of construction:				
	1600 - 1699	1800 - 1899 X 1900 - Present \square	architect:builder:			
AREA			e estat a forma de la companya de la			
	- ARCHEOLOGY-PREHISTORIC ARCHEOLOGY-HISTORIC X AGRICULTURE X ARCHITECTURE ART X COMMERCE COMMUNICATIONS COMMUNITY PLANNING CONSERVATION ECONOMICS	<pre> ENGINEERING EXPLORATION/SETTLEMENT</pre>	SCULPTURE			

The town of Lewisberry was laid out in 1796 by Eli Lewis, a Quaker storekeeper. The village quickly became the focal point of this rich agricultural area. Services offered to the farmers included Lewis's store established in 1780, a grist mill built on Bennett's Run by John Harmon in 1785, as well as blacksmith and tinsmith shops, and wagon wheel works. By 1825 the manufacturing of guns, matches, farm implements, small coffee mills, and window springs had developed. Also a tannery, saw mill, and earthenware pottery shop were located near the borough. Eight day clocks were manufactured by Amos Clark and William Smith around 1835 published an agricultural newspaper. In 1815 a post office was established and in 1832 the town was incorporated, becoming the third borough in York county. The most prosperous period of Lewisberry development was between 1830 and 1845.

The citizens of Lewisberry supported education from the town's inception and in 1856 built a two story brick school house. This building housed the elementary school on the first floor and a three year high school upstairs. Though now empty, plans for re use as a library are underway. At one time the town also maintained its own telephone company and continues to have its own electric company. Lewisberry was a selfsufficient community during most of the nineteenth century.

ORGANIZATION Historic York, Inc. TELEPHONE 843-0320
(if any)

STREET 135 Willis Run Road CITY York

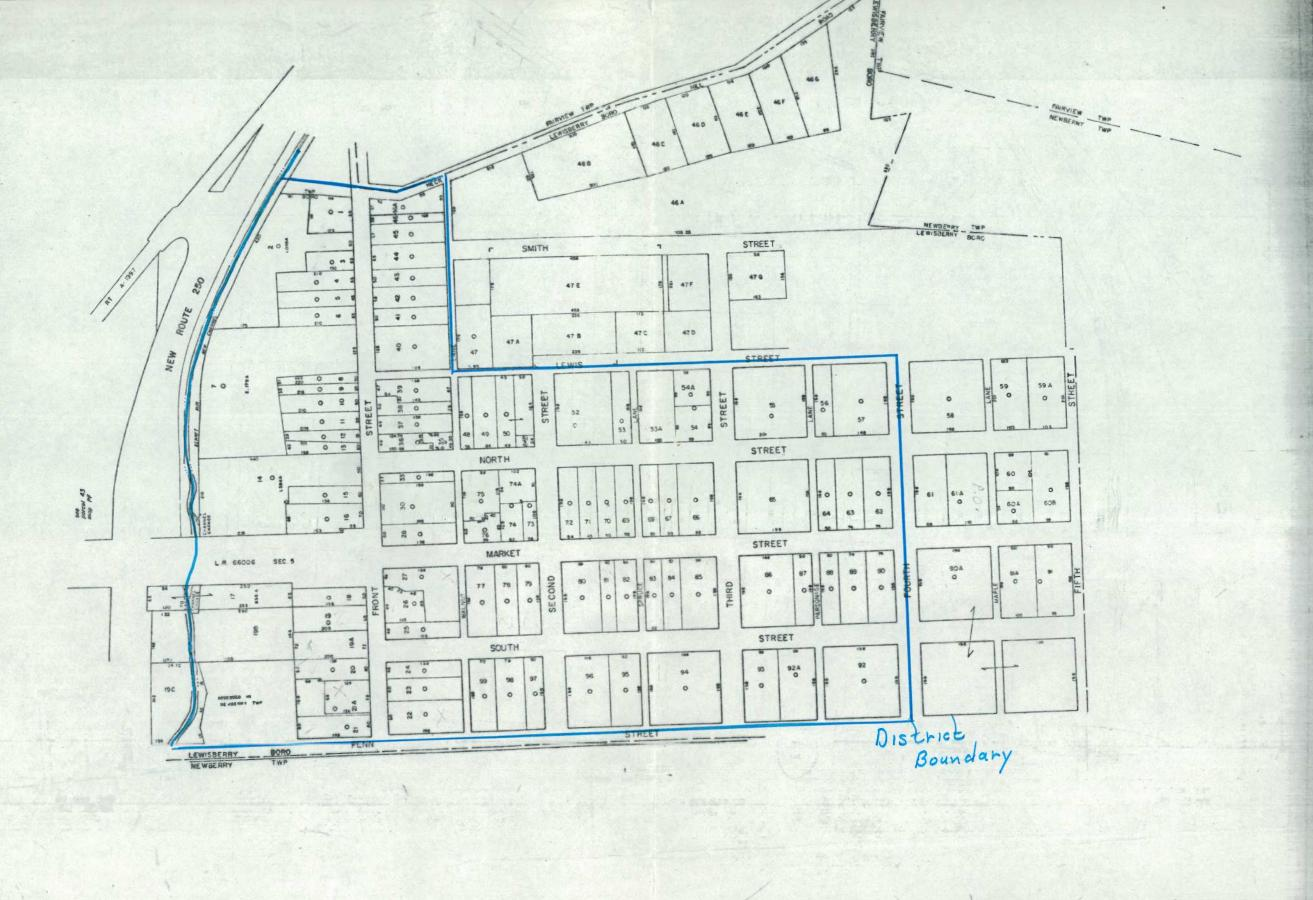
STATE Pa. ZIP 17404 DATE July 9, 1980

12 SEND COMPLETED FORM TO:

Office of Historic Preservation

Pennsylvania Historical and Museum Commission

P. O. Box 1026 Harrisburg, Pennsylvania 17120



DATE ARRIVET COMPS

BEALE F- DOT

SCALE F- DOT

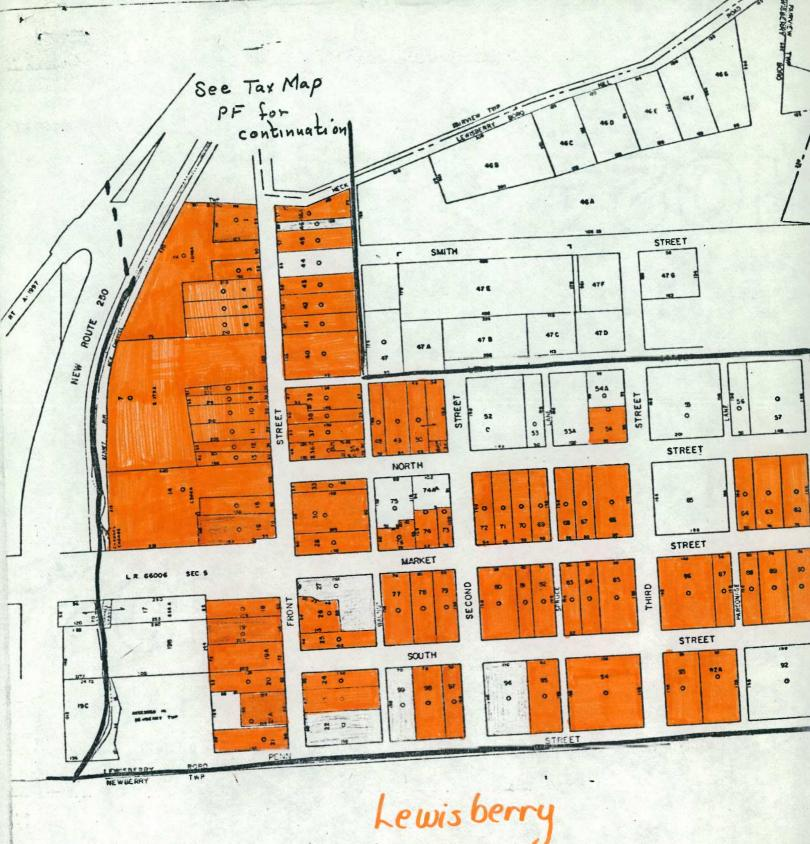
SCALE F- DOT

THE DISTRICT COMPS

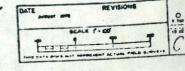
SCALE F- DOT

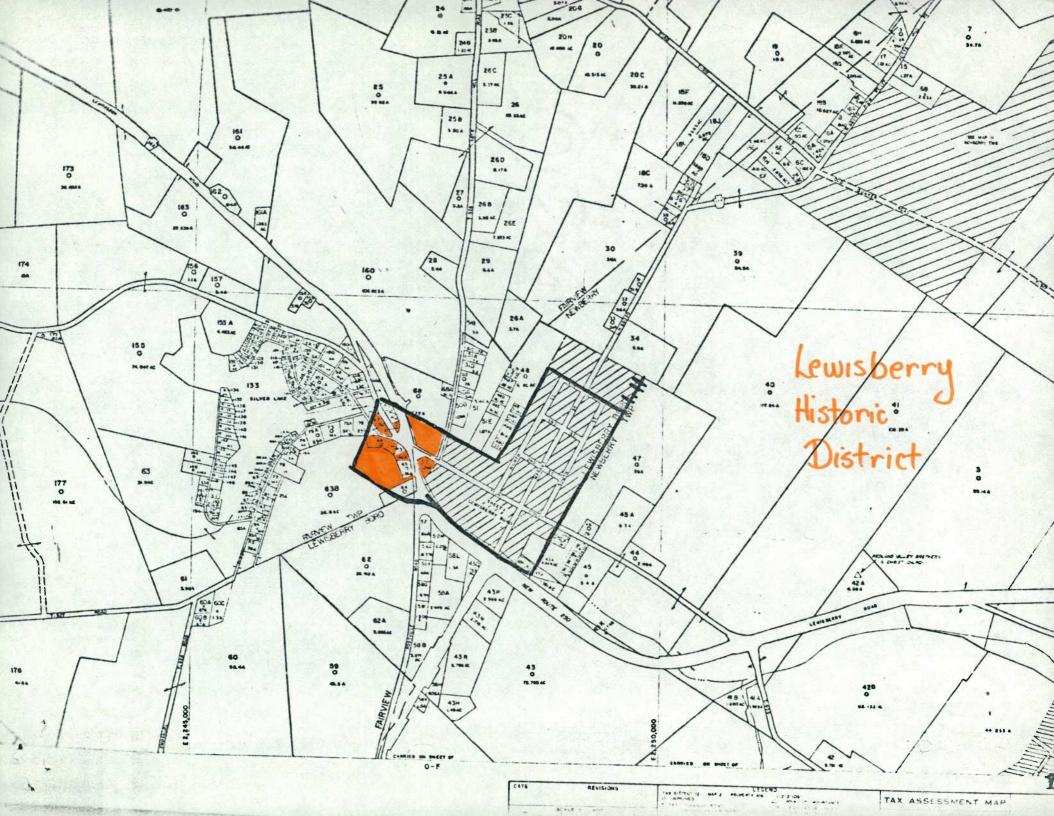
THE DISTRICT COMPS

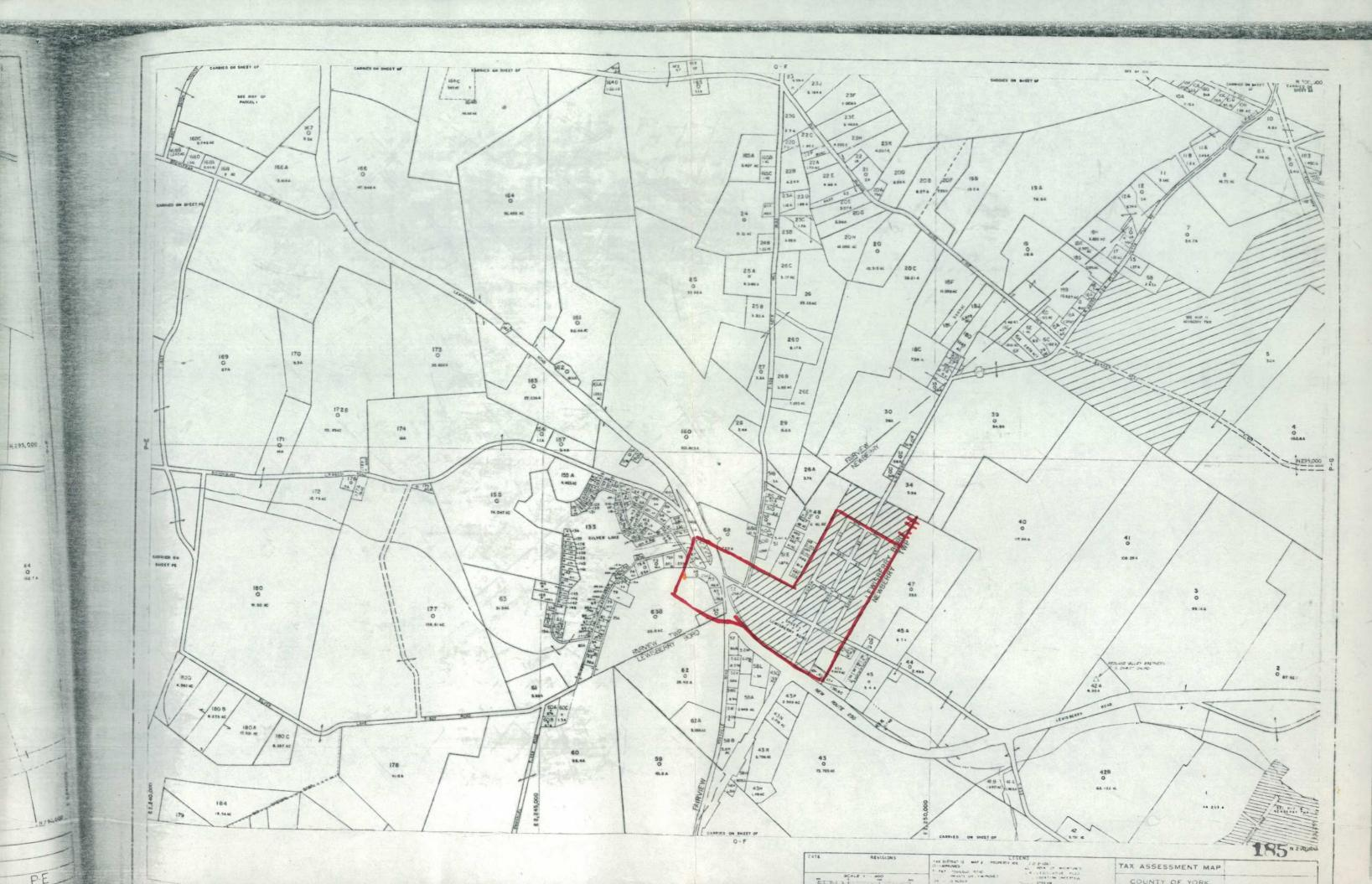
THE DISTRI

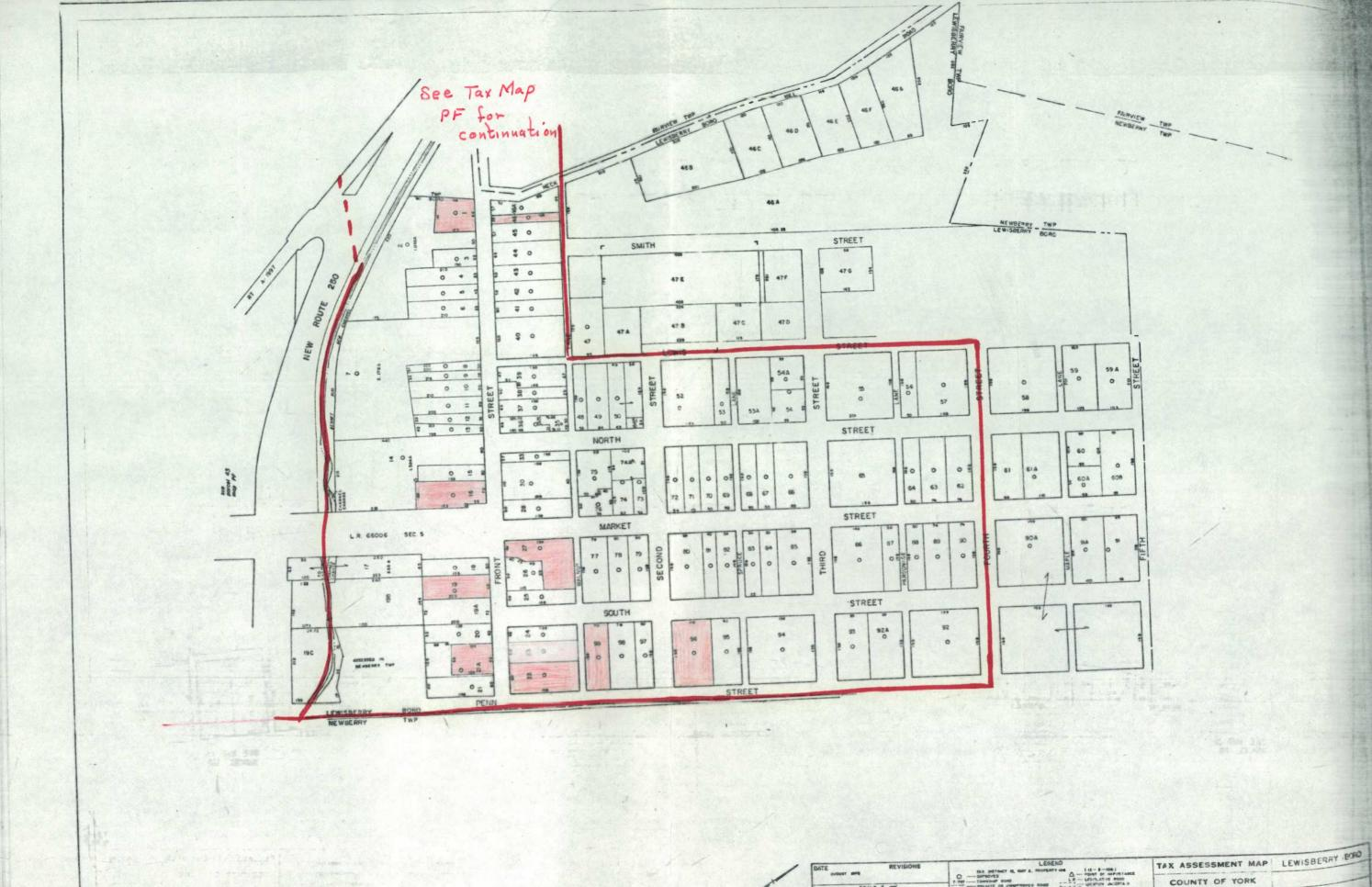


Lewis berry Historic District









PENNSYLVANIA

331



Iewisberry Historic District
York County
PD: 2/84 PC: J.Barshinger
NL: Historic York, Inc.
PV: E. side Market St. looking S. from Fourth St.



Iewisberry Historic District
York County
PD: 2/84 PC: J.Barshinger
NL: Historic York, Inc.
PV: Iewisberry School (1856)
now a library. E. & S.
elevation.



Lewisberry Historic District York County
PD: 2/84 PC: J.Barshinger
NL: Historic York, Inc.
PV: W. side Market St. looking

SW.



Lewisberry Historic District

York County
PD: 2/84 PC: J.Barshinger
NL: Historic York, Inc.
PV: Market St. looking N. from
near Second Street



Iewisberry Historic District
York County
PD: 2/84 PC: J.Barshinger 5
NL: Historic York, Inc.
PV: Market St. looking N.
from Front St.



Lewisberry Historic District
York County
PD: 2/84 PC: J.Barshinger
NL: Historic York, Inc.
PV: Intrusion @ corner of
Market and Front Sts.



Lewisberry Historic District York County PD: 2/84 PC: J.Barshinger NL: Historic York, Inc. PV: Brownstone cabin on N.

side of Front St. just E. of Market. (ca. 1798) (parcel# 26)



Lewisberry Historic District

York County
PD: 2/84 PC: J.Barshinger
NL: Historic York, Inc.
PV: Front St. from Market St.

looking NW.




Lewisberry Historic District
York County
PD: 2/84 PC: J.Barshinger
NL: Historic York, Inc.
PV: Intrusion on N. side of
Front St.- new fire hall.



Lewisberry Historic District
York County
PD: 2/84 PC: J.Barshinger
NL: Historic York, Inc.
PV: S. side Front St. looking
W. from near North St.



Lewisberry Historic District York County
PD: 2/84 PC: J.Barshinger
NL: Historic York, Inc.
PV: W. side North St. looking
S. from Second St.




Lewisberry Historic District York County
PD: 2/84 PC: J.Barshinger
NL: Historic York, Inc.
PV: North St. from Front St.

looking N.



Iewisberry Historic District
York County
PD: 5/80 PC: R.Roberts
PV: Brownstone structure on S.
side of Front St., dated
1816. (parcel # 7)




Lewisberry Historic District

York County
PD: 2/84 PC: J.Barshinger
NL: Historic York, Inc.
PV: N. side Front St. looking

east.




Lewisberry Historic District York County
PD:2/84 PC: J.Barshinger 15
N: Historic York, Inc.
PV: Front St. looking SE from
Heck Hill Road.



Lewisberry Historic Dist. York County
PD: 4/84 PC: J.Barshinger
NL: Historic York, Inc.
PV: View from Front St.
looking across Rt. 250.



Lewisberry Historic Dist.
York County
PD: 4/84 PC: J.Barshinger
NL: Historic York, Inc.//
PV: Brownstone dwelling
(1812) on Silver Lake
Road.



iLewisberry Historic Dist.
York County
PD: 4/84 PC: J.Barshinger
NL: Historic York, Inc.
PV: Looking south from /8
Silver Lake Rd. to
brownstone mill (1785)
and house (1764).
Note mill race in fore
ground.




Lewisberry Historic Dist.
York County
PD: 4/84 PC: J.Barshinger
NL: Historic York, Inc.
PV: Intrusion-the Silver
Lake Inn--located

Lake Inn--located along Rt. 250. Note stone barn (1796) in


background.




Lewisberry Historic Dist.
York, County
PD: 4/84 PC: J.Barshinger
NL: Historic York, Inc. 20
PV: Felker House (1796)
looking West from Old
Rossville Rd.
























RECEIVED


OCT 29 1981

PH & MC

Historic Preservation

SusanHere is the second set of
Lewisberry photographs that you
had requested earlier sim sorry
about all of the confusion and
the many different mailings required.

Sincerely, Karene Pathood Historic York, Inc.



Cookes House

Historic York, Inc. Has restored this early Georgian house on the banks of Conorus Creek.

Hermanus Bott Built the stone structure in 1761 and it was later occupied by his son-in-law, Johannes Cookes.



Lutrusion Mapl Sot 1



Dutricia map 1 lot 16



Lutrusion map 1 lot 19



Lewisberry Sutrusion mapl det 21A



Lutrusia Map 1 dot 22



Lutrusian map 1 dot 27



Lewisberry Lutrusion map (Lot 44



Lutrución Sot 46 mapl



Lutrusia Map 1 dot 53



Leuris berry Leutrinoisi Mapl dot 55



dewis berry Lutrusisk Map 1 Lot 56



Levisberyword Map 1 det 92



Lutinois Map 1 28+ 96



map 1+ 99 Lewisberry Sutrusion



Tax Parcely Front St.



Front St. Tax Parcel 14



Front St Top Panel 26



Tox Percel 33.



Tox Parcels 38 + 39



Front St.



market St Tax Parcel 64



Market St Tax Parcel 72



Tax Parcel 89 market St



South St.

Tax Barcel 93



PENNSYLVANIA HISTORICAL AND MUSEUM COMMISSION

WILLIAM PENN MEMORIAL MUSEUM AND ARCHIVES BUILDING BOX 1026 HARRISBURG, PENNSYLVANIA 17120

August 17, 1984

Jay Barshinger Historic York, Inc. PO Box 2312 York, PA

> Re: Lewisberry Historic District York County

Dear Mr. Barshinger:

After carefully reviewing the National Register nomination form for the above-listed property, the Bureau for Historic Preservation is returning the form to you for revisions. We have detailed the needed changes and/or needs for additional information on the enclosed nomination checklist. Also enclosed with this letter is a blank National Register nomiation form and the following items as indicated:

X	latest typed copy of your nomination form
	xerox of form with editorial comments
	maps
	photos
	Bureau for Historic Preservation manual,
	The National Register Process in PA
	List of Consultants who prepare NR forms
	National Park Service comments
	Other:

All other submitted materials have been retained at the Bureau for Historic Preservation.

We regret having to return nomination forms, but due to the volume of nomination activity returns are the best ways to promote timely preparation of nominations to standards required in the National Register process. The Bureau for Historic Preservation is always willing to review drafts of nominations prior to submission on nomination forms. If you have any questions please call us at (717) 783-8946.

Sincerely

Greg Ramsey, Chief

Division of Preservation Services Bureau for Historic Preservation

BUREAU FOR HISTORIC PRESERVATION NATIONAL REGISTER NOMINATION CHECKLIST

	Date 7/23/84
	Reviewer April Doutris long
Name	of Property LENGESTEV
Count	Y /DEK
this	bove nomination is being returned to you because of problems in the checked below and/or on the second page of this form. Please return form when the nomination is resubmitted.
recnn	ical Review
	Name Name
	Location
	Classification
	CategoryOwnershipStatusPresent Use
	Owner of Property
	Location of Legal Description
	Representation in Existing Surveys
	Description
	ConditionOriginal Site/Moved(w/date)
	Significance
	Period Areas of Significance Specific Dates
	Major Bibliographical References
	Geographical Data
	AcreageQuad Name Quad Scale UTM
	Verbal Boundary Description and/or Site Plan or Tax Map
	Form Prepared By
	Photographs
	Maps Maps
	USGS MapSite Plan/Sketch Map Historic District
	Comments: Map

Substantive Review Problems (see reverse)

Substa	ntive Review				
/ Descrip	otion - what are the prosters referred to in fact ??				
	Incomplete/Inaccurate: what are the white things (stones?) just off				
	Alterations: The roadway? Description of setty could				
[Dates: le improved.				
B	coundary Selection/Justification				
/ 0	ther: should be clarification of differences or similarities between up & down				
_ Signifi	cance - Who was Cope is why is this bridge named for him?				
	?00 Weak or General: Engineery would be more appropriate and of				
P	poorly Related to Resource: signif then architecture.				
	Confusing/Incomplete:				
	context: Context ought to be expanded.				
	Integrity:				
P	eriod of Significance Unclear:				
E	xception(s) to Criteria not Justified:				
0	ther:				
_ Bibliog	raphy:				
∠ Geograp	hical Data				
A	creage:				
	BD - boundary protification assuring that all of bridge is included.				
_ Photogra					
1	nadequate Coverage:				
Po	porly Labeled/Not Keyed to Map				
01	ther:				
Maps					
U8	SGSSketch				
	Missing				
<u> - i</u>	Location Resource(s)				
Ξ	Boundary Lines ,				
	Descrepancies				
	Other				

Comments:

on back if needed. THREAT TO PROPERTY: Is this property threatened by proposed alterations or demolition? yes no Please explain: TAX REFORM ACT BENEFITS Federal tax laws provide incentives for rehabilitation of income producing historic properties. (1) Does the owner intend to pursue the tax benefits? _____ yes ____ no ____ do not know (2) If yes, a "Request for Certification of Significance (Part 1)" must be filed before a property will be considered under this priority. (Forms are available from the Bureau for Historic Preservation.) Has Part I been filed? no ____ yes (date ____) LEVEL OF SIGNIFICANCE In your opinion what is the level of significance of the property? LOCAL: Did this property play an important role in the historical or architectural development of your town or county? STATE: Is this property important to people throughout the state because of its role in the historical or architectural development of the state? NATIONAL: Does this property possess significance to the development of the history and architecture of the nation as a whole? Please explain:

NOMINATION PRIORITY: Please check appropriate

boxes and explain in more detail. Additional space

LEWISBERRY

....

Sect 8 is the problem.

A lot of discuss. of the Lewis family to but do any of the bldgs. specifically relate to any specific family members?

Do any of the bldge (apart from the mill) relate sperficulty to the cottage industries discussed?

are linked to the abolition theme?

good themes are presented the resources are not shown to demonstrate these themes (except for architecture)

be rewritten with more direct linkage histy reference to resources or if this is not assible, edited for exchit. emphasis.

981-111.84

Also: Sect 7 does not assess integrity

Need a purto which corroborates last sent ai

Seet. 7, page 1.

.... Jewisberry H.D. 1833 allowny General - 1858 Chief Justice? Summery & a bit roudon. venture - a lot of fermily lustery - fourts founds impto, but why need four to reflect that pronumence. - no sense of development, Pretty good abolition history. OK for Sept.



JUL 11 REC'D

July 9, 1984

Paul Doutrich Bureau for Historic Preservation P.O. Box 1026 Harrisburg, pa 17120

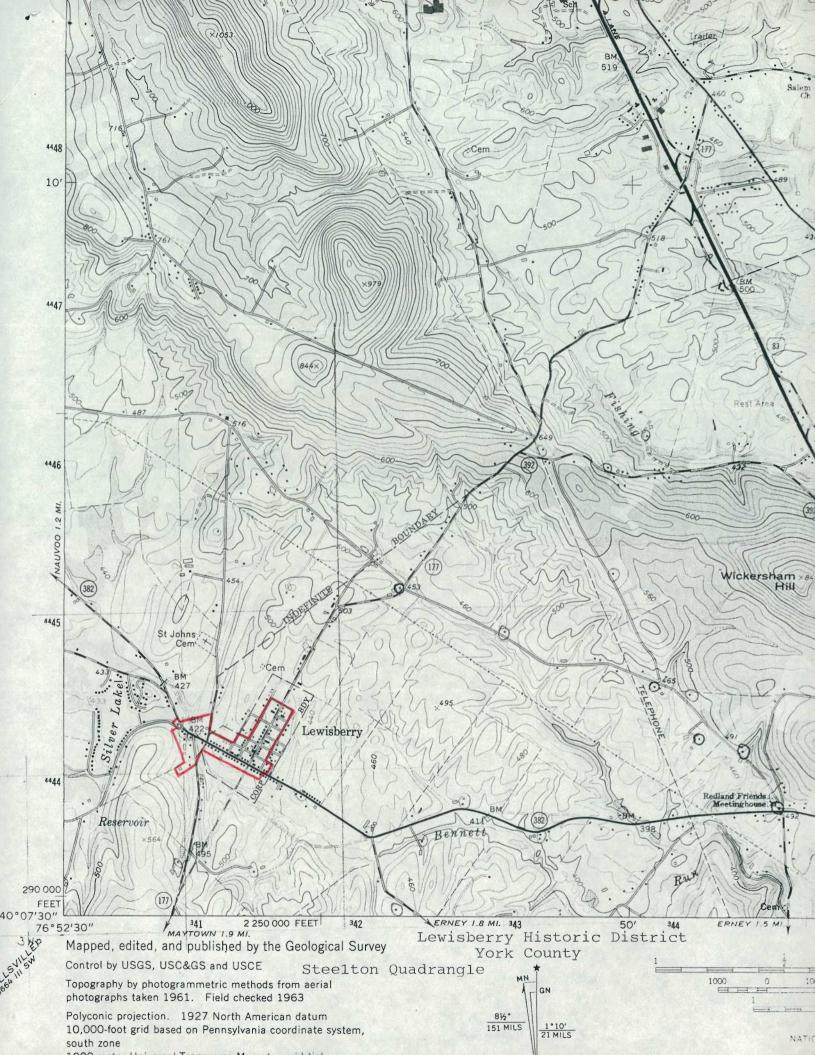
Dear Paul:

I couldn't recall if I enclosed a copy of the topo sheet for the Lewisberry Historic District when I sent the nomination. I've enclosed a copy in case I forgot.

Sincerely,

Jay Barshinger

JRB/wk Enclosures





COMMONWEALTH OF PENNSYLVANIA PENNSYLVANIA HISTORICAL AND MUSEUM COMMISSION

WILLIAM PENN MEMORIAL MUSEUM AND ARCHIVES BUILDING BOX 1026

HARRISBURG, PENNSYLVANIA 17120

June 30, 1981

Lisa Jensen Historic York, Inc. P.O. Box 2312 York, Pennsylvania 17405

> Re: Lewisberry Historic District York County

Dear Lisa:

I have been asked to review the nomination for Lewisberry Historic District for technical completeness. Before this nomination can be reviewed for the Pennsylvania Inventory of the National Register until the following deficiencies are submitted.

1) Building Inventory: This is almost complete by using the survey cards, only the following are missing and will need to be submitted:

Dec. 10/18/81

PF 64	Lewisb	Lewisberry		
PF 69	#196	#52	₩65	
PF 65	√# 17	\#53	*#74A	
	# 22	₩53A	* #75	
	# 27	#55	#99	
	# 44	#56	#96	
	# 46	#57	#92	

- 2) The history presented in the Statement of significance is fine, however there needs to be an assessment and evaluation of the towns significance using the National Register Criteria and definitions (enclosed).
- A more exact verbal boundary description using feet and compass directions.
 - 4) Need several photos of the intrusions (2 sets of 3"x5" will be adequate).

Your help in supplying this needed information is greatly appreciated. I have enclosed copies of the district maps with the properties marked which we will need descriptions, address and photos of before registration.

Sincerely,

Susan M. Zacher National Register Coordinator Division of Preservation Services Bureau for Historic Preservation

cc: Charles Dunlevey

DETERMINATION OF ELIGIBILITY NOTIFICATION

National Register of Historic Places Heritage Conservation and Recreation Service

Name of property: Lewis	erry Historic District	
Location: York County		State: _{PA}
Request submitted by: HU	/CD/Thomas Foust	
Date received: 9-3-80		ormation received:
Opinion of the State His	ric Preservation Office	r:
	Eligible No	Response
		kably intact village that once served on the control of particular interest are the recare represented in this village."
The Secresary of the Inter		
Eligible Applicable		Not Eligible
of a range of building typ dependent structures. The century, the district is s	sberry district is rema s including residential focal point of an agric gnificant as an intact developed during the 1s	visberry which was laid out in the arkably well preserved, consisting and a variety of cultural area during the 19th embodiment of a milling, marketing, thalf of the 19th century in
□ Documentation insuffici (Please see accompany		additional materials required)
	ly	nn A. Beebe
		per of the National Register

FHR 8-265 2/79

Date: 007 2 1 1980



YORK COUNTY PLANNING COMMISSION

TIB PLEASANT ACRES ROAD YORK, PENNSYLVANIA 17402

TELEPHONE: (717) 757-2647

August 29, 1980

Ms Carol Shull National Register of Historic Places U.S. Dept. of the Interior 440 G Street, N.W. Washington D.C. 20243

Dear Ms Shull:

Enclosed is the necessary documentation for a determination of eligibility for inclusion on the National Register of Historic Places of the Borough of Lewisberry, York County, Pennsylvania.

The County is proposing to use Community Development Block Grant funds to develop a combination community and medical center in the Old Lewisberry school. We have contacted the State Historic Preservation Officer, whose comments are included. Our present plans call for renovating the school and constructing an addition to accommodate the various community groups which will be utilizing the buildings.

We need a determination of eligibility in order for us to proceed with the design of this project. Your prompt consideration of this request would be greatly appreciated.

Sincerely

TF/jk Encl. Thomas Foust CD Coordinator



COMMONWEALTH OF PENNSYLVANIA PENNSYLVANIA HISTORICAL AND MUSEUM COMMISSION

WILLIAM PENN MEMORIAL MUSEUM AND ARCHIVES BUILDING BOX 1026

HARRISBURG, PENNSYLVANIA 17120

August 20, 1980

Mr. Thomas M. Foust Community Development Coordinator York County Planning Commission 118 Pleasant Acres Road York, Pennsylvania 17402

Dear Mr. Foust:

The staff of the Office of Historic Preservation has reviewed documentation on the Lewisberry School. In my opinion as State Historic Preservation Officer the school is eligible for the National Register of Historic Places as part of a larger National Register Historic District. The Borough of Lewisberry is a remarkably intact willage that once served a rich agricultural area in northern York County. Of particular interest are the red sandstone houses in this area, a number of which are represented in this village.

This information, the inventory form, the boundary map and photographs, should be sent to Carol Shull of the National Register at the following address: National Register of Historic Places, U.S. Department of the Interior, 440 G Street, N.W., Washington, D.C. 20243.

A copy of the form and map are enclosed for your convenience. Our office will be able to concur with the County Planning Commission on a finding of no adverse effect, if we have an opportunity to review the proposed work on the building. All work should conform to the Secretary of the Interior's Standards for Rehabilitation. If you have any further questions please contact Brenda Barrett or Bill McLaughlin of my staff at (717) 783-8947.

Very traly yours,

Ed Weintraub

State Historic Preservation Officer

cc: Carol Shull, Acting Keeper National Register of Historic Places RECEIV

AUG 2 6 1980

PLANNING



United States Department of the Interior

HERITAGE CONSERVATION AND RECREATION SERVICE WASHINGTON, D. C. 20243

IN REPLY REFER TO: 436

ER 81 133 0475

OCT 2 | 1980

Mr. Thomas Foust
CD Coordinator
York County Planning Commission
118 Pleasant Acres Road
York, Pennsylvania 17402

Dear Mr. Foust:

Thank you for your letter requesting a determination of eligibility for inclusion in the National Register pursuant to Executive Order 11593 or the National Historic Preservation Act of 1966, as amended. Our determination appears on the enclosed material.

As you understand, your request for our professional judgment constitutes a part of the Federal planning process. We urge that this information be integrated into the National Environmental Policy Act analysis in order to bring about the best possible program decisions. This determination does not serve in any manner as a veto to uses of property, with or without Federal participation or assistance. Any decision on the property in question and the responsibility for program planning concerning such properties lie with the agency or block grant recipient after the Advisory Council on Historic Preservation has had an opportunity to comment.

We are pleased to be of assistance in the consideration of historic resources in the planning process.

Sincerely yours,

Carol D. Shull

Acting Keeper of the National Register

Carol D. Shull

Enclosure

RECEIVED OCT 271980

PH & MC Historic Preservation

DETERMINATION OF ELIGIBILITY NOTIFICATION DISTRIBUTION

cc: State Historic Preservation Officer: Mr. Ed Weintraub

Federal Representative: Mr. Robert C. Embry, Jr.

Bureau Liason: Mr. Richard H. Broun

Advisory Council on Historic Preservation: Washington, D.C.

September 26, 1980

The Honorable Richard Pelton Box 14 Lewisberry, Pennsylvania 17401

> In Re: Lewisberry School York County

Dear Honorable Pelton:

I am extremely pleased to advise you that Lewisberry School has been evaluated by our staff and determined to be worthy of inclusion in the Pennsylvania Inventory of Historic Places, which we maintain for this Commission. The Inventory is a listing of important properties and areas used to assist public officials and private citizens in planning numerous projects and activities.

As you may know, critical natural resources like air, forests and water receive very special consideration during the planning and execution of various public and private development projects. Similarly, the preservation of valuable historic resources should be considered fully as our communities continue to grow and prosper. The inventory contains thousands of historic sites, structures and districts we believe worthy of consideration in planning undertakings that might affect the preservation of an important part of Pennsylvania's rich heritage.

If you would like more information about any aspect of our restoration or historic preservation program, please call us at 717-787-4363.

Sincerely,

Ed Weintraub State Historic Preservation Officer

By: Barbara Philpott Office of Historic Preservation

EW:BP:kad
cc: William C. McKinley
Rebecca Roberts
Bruce Smith